Design for a better *future /*

AIRTRUNK

ANNUAL COMPLIANCE REPORT (EPBC 2019/8417) 31/10/2020 TO 31/10/2021

COMMERCIAL DEVELOPMENT AT 210 SWANN DRIVE, DERRIMUT, VICTORIA

٧SD

FEBURARY 2022 PUBLIC

Question today Imagine tomorrow Create for the future

Annual Compliance Report (EPBC 2019/8417) 31/10/2020 to 31/10/2021 Commercial Development at 210 Swann Drive, Derrimut, Victoria

AirTrunk

WSP Level 15, 28 Freshwater Place Southbank VIC 3006

Tel: +61 3 9861 1111 Fax: +61 3 9861 1144 wsp.com

REV	DATE	DETAILS	
0	15/02/2022	Draft for comment	

	NAME	DATE	SIGNATURE
Prepared by:	Justin Pegg	21/02/2022	AND -
Reviewed by:	Samantha Vertucci	21/02/2022	Mitori
Approved by:	Nic McCaffrey	2202/2022	N.M.Coffing

This document may contain confidential and legally privileged information, neither of which are intended to be waived, and must be used only for its intended purpose. Any unauthorised copying, dissemination or use in any form or by any means other than by the addressee, is strictly prohibited. If you have received this document in error or by any means other than as authorised addressee, please notify us immediately and we will arrange for its return to us.

EPBC 2019/8417



Our ref: PS120946-ECO-ACR_YR2-Rev0.docx

Your ref: EPBC 2019/8417

By email and post post.approvals@environment.gov.au

22 February 2022

Public

Audit and Assurance Section Compliance and Enforcement Branch Environment Assessment and Compliance Division Department of the Environment GPO Box 787, Canberra ACT 2601

To whome it may concern

Annual Compliance Report (EPBC 2019/8417) 31/10/2020 to 31/10/2021 Commercial Development at 210 Swann Drive, Derrimut, Victoria

This Annual Compliance Report documents compliance against conditions of approval and provides results of annual offset site monitoring for EPBC Act Approval (EPBC 2019/8417) for the 31/10/2020-31/10/2021 reporting period.

I hope this satisfies your requirements on this matter. If clarification or further information is sought, please contact me on 03 8662 6260 or justin.pegg@wsp.com.

Yours sincerely

Justin Pegg Associate Ecologist

Level 15, 28 Freshwater Place Southbank VIC 3006

Tel: +61 3 9861 1111 Fax: +61 3 9861 1144 www.wsp.com

vsp

TABLE OF CONTENTS

1	ANNUAL COMPLIANCE REPORTING1		
1.1	PROJECT – ACTION1		
1.2	APPROVAL UNDER THE EPBC ACT 1		
1.3	COMPLIANCE REPORT 1		
2	ANNUAL MONITORING – OFFSET MANAGEMENT PLAN8		
2.1	SUMMARY OF RESULTS 8		
REFERENCES10			

LIST OF TABLES

TABLE 1.1	APPROVAL CONDITIONS COMPLIANCE
.,	

LIST OF APPENDICES

APPENDIX A MAPS OF IMPACT AREA AND OFFSET AREA
REPLICATED FROM EPBC APPROVAL 2019/8417
APPENDIX B OFFSET MANAGEMENT PLAN; ANNUAL
MONITORING APPENDICES
APPENDIX C LANDOWNER REPORTING
APPENDIX D DECLARATION OF ACCURACY
APPENDIX E WSP PHOTOPOINTS – DECEMBER 2020

1 ANNUAL COMPLIANCE REPORTING

1.1 PROJECT – ACTION

In 2019, AirTrunk Operating Pty Ltd proposed to establish a commercial development at 210 Swann Drive, Derrimut, Victoria. The proposed action was referred to the Australian Government Department of Agriculture, Water and the Environment (DAWE) (EPBC 2019/8417) for impacting 2.444 hectares of the *Environment Protection and Biodiversity Conservation Act 1999* (EPBC Act) listed Threatened Ecological Community 'Natural Temperate Grassland of the Victorian Volcanic Plain' (NTGVVP) – Critically Endangered, and 2.444 hectares of habitat for the Vulnerable Striped Legless Lizard *Delma impar*.

1.2 APPROVAL UNDER THE EPBC ACT

AirTrunk Operating Pty Ltd received approval for the action on 23 October 2019. One of the conditions of approval (Condition 12 of EPBC Act Approval 2019/8417) was to provide DAWE with an Annual Compliance Report, to be submitted within 60 days of the anniversary of the date of commencement/approval.

As per the Deed of Agreement with DAWE dated 14 April 2020, EPBC approval (2019/8417) was transferred from AirTrunk Operating Pty Ltd, to Air Trunk Pty Ltd (as trustee for AirTrunk Melbourne Land Trust).

1.3 COMPLIANCE REPORT

The reporting period for this compliance report is for the second 12 months following commencement of the action which occurred on 31/10/2019, and thus this reporting covers the period 31/10/2020 - 31/10/2021.

The compliance against approval conditions is provided in Table 1.1 below. Compliance reporting has been undertaken as per the Federal *Annual Compliance Reporting Guidelines* (DoE, 2014).

To assess annual compliance WSP has fulfilled requirements for ecological third party annual monitoring and reporting commitments as per the approved Offset Management Plan (OMP) (EHP, 2019a) for year 1 of the offset. Annual reporting undertaken by WSP against the OMP commitments is provided in Appendix B-1. Landowner annual monitoring and reporting commitments are provided in Appendix C.

As required by the *Annual Compliance Reporting Guidelines* (DoE, 2014), the declaration of accuracy is attached as Appendix D.

Mapping of the action area and offset area as shown in the Approval have been provided in this report for convenience below.

Table 1.1Approval conditions compliance

CONDITION OF APPROVAL	REQUIREMENT	COMPLIANT/NON- COMPLIANT	EVIDENCE SUPPORTING CLAIMS REGARDING COMPLIANCE OF NON-COMPLIANCE
1	 In the study area, the approval holder must not clear more than: a 2.444 hectares of NTGVVP. b 2.444 hectares of Striped Legless Lizard habitat. 	Compliant	Clearance was undertaken in accordance with the EPBC Approval and can be confirmed in writing by Air Trunk if required.
2	Prior to the commencement of the action, to compensate for the loss of up to 2.444 ha of NTGWP and 2.444 ha of Striped Legless Lizard habitat, the approval holder must control the offset area, must provide the Department with written evidence of the approval holder's effective management authority over the offset area, and must implement the offset management plan at the offset area. The approval holder must continue to implement the offset management plan until the approval expires.	Compliant	Landowner confirmed commencement of management, as per Offset Management Plan (EPBC 2019/8417) on 21 October 2019 via email. DAWE notified via EMKC email dated 29 October 2019.
3	Within 5 months of the date of approval, the approval holder must secure the offset area.	Compliant	Credit Trade Agreement securing the offset area signed 23 December 2019.
4	 Notify department with: a written evidence that offset has been secured. b Shapefile of offset attributes 	Compliant	 a Department notified by email on 29 October 2019. b Shapefile submitted via email on 9 October 2019. Emailed to Robert.Kirby@Environment.gov.au

CONDITION OF APPROVAL	REQUIREMENT	COMPLIANT/NON- COMPLIANT	EVIDENCE SUPPORTING CLAIMS REGARDING COMPLIANCE OF NON-COMPLIANCE
5	The approval holder must implement the CEMP and weed measures for the duration of the approval.	Compliant	Communications received via email on 15/12/2020 from a senior project manager stating: have adhered to the measures identified in the PD and CEMP by routinely and continuously monitoring and managing the weeds on the 210 site throughout the development construction works. Inspections have been undertaken by our on site Health, Safety and Environment Committee made up of personnel, Airtrunk representative and sub-contractor representative during their weekly site walks
6	Notify department of commencement of the action within 10 business days of commencement.	Compliant	Action commencing on 31 October 2019. Department notified via EMKC email on 29 October 2019.
7	If the commencement of the action does not occur within 5 years from the date of this approval, then the approval holder must not commence the action without the prior written agreement of the Minister.	Not applicable	Action commenced on 31 October 2019.
8	The approval holder must maintain accurate and complete compliance records.	Compliant	Compliance recording requirements were met for year 1 in the ACR published at: <u>https://www.airtrunk.com/policies-reports/</u>
			Compliance recording requirements will be met for year 2 with this report to be published at the same link.
			WSP will maintain accurate and complete records of works undertaken by WSP, and compliance with the OMP.
9	If the Department makes a request in writing, the approval holder must provide electronic copies of compliance records to the Department within the timeframe specified in the request.	Not applicable	To be submitted electronically to DAWE upon request if required.

CONDITION OF APPROVAL	REQUIREMENT	COMPLIANT/NON- COMPLIANT	EVIDENCE SUPPORTING CLAIMS REGARDING COMPLIANCE OF NON-COMPLIANCE
10	 The approval holder must: a submit plans electronically to the Department for approval by the Minister; b publish each plan on the website within 20 business days of the date the plan is approved by the Minister or of the date a revised action management plan is submitted to the Minister or the Department, unless otherwise agreed to in writing by the Minister; c exclude or redact sensitive ecological data from plans published on the website or provided to a member of the public; and d keep plans published on the website until the end date of this approval. 	Compliant	 a Mapping undertaken in Year 1 as a part of the ecological monitoring is provided in Appendix B-5 in this report. b Plan is to be published by, and hosted on, AirTrunk's website at https://www.airtrunk.com/policies-reports/. c No ecologically sensitive data to be published d Plans to be published until all approval requirement satisfied.
11	The approval holder must ensure that any monitoring data (including sensitive ecological data), surveys, maps, and other spatial and metadata required under a plan, is prepared in accordance with the Department's Guidelines for biological survey and mapped data (2018) and submitted electronically to the Department in accordance with the requirements of the plan.	Compliant	Minister has received plans. Offset Management Plan provided as a part of the final Preliminary Documentation – 19 September 2019. Year 2 digital data collected by WSP is to be sent with this Annual Compliance Report in addition to that previously sent for Year 1.

WSP Feburary 2022 Page 4

CONDITION OF APPROVAL	REQUIREMENT	COMPLIANT/NON- COMPLIANT	EVIDENCE SUPPORTING CLAIMS REGARDING COMPLIANCE OF NON-COMPLIANCE
12	 The approval holder must prepare a compliance report for each 12 month period following the date of commencement of the action, or otherwise in accordance with an annual date that has been agreed to in writing by the Minister. The approval holder must: a publish each compliance report on the website within 60 business days following the relevant 12 month period; b notify the Department by email that a compliance report has been published on the website c and provide the weblink for the compliance report within five business days of the date of publication; d keep all compliance reports publicly available on the website until this approval expires; e exclude or redact sensitive ecological data from compliance reports published on the website; and f where any sensitive ecological data has been excluded from the version published, submit the full compliance report to the Department within 5 business days of publication. 	Compliant	 a Compliance report to be published by AirTrunk at https://www.airtrunk.com/policies-reports/ b Notification to be done by email complete with this report. c Link to be sent to post.approvals@environment.gov.au d Report to be published until all conditions of this approval satisfied. e No ecologically sensitive data provided f Not applicable, as no ecologically sensitive data provided.

WSP Feburary 2022 Page 5

CONDITION OF APPROVAL	REQUIREMENT	COMPLIANT/NON- COMPLIANT	EVIDENCE SUPPORTING CLAIMS REGARDING COMPLIANCE OF NON-COMPLIANCE
13	 The approval holder must notify the Department in writing of any: incident; non-compliance with the conditions; or non-compliance with the commitments made in plans. The notification must be given as soon as practicable, and no later than two business days after becoming aware of the incident or non-compliance. The notification must specify: a any condition which is or may be in breach; b a short description of the incident and/or non-compliance; and c the location (including co-ordinates), date, and time of the incident and/or non-compliance. In the event the exact information cannot be provided, provide the best information available. 		Notification to the department is achieved by this report. No non- compliance in year 2.
14	 The approval holder must provide to the Department the details of any incident or non- compliance with the conditions or commitments made in plans as soon as practicable and no later than 10 business days after becoming aware of the incident or non-compliance, specifying: a any corrective action or investigation which the approval holder has already taken or intends to take in the immediate future; b the potential impacts of the incident or non-compliance; and c the method and timing of any remedial action that will be undertaken by the approval holder. 	Compliant	 a Issues were raised with the Landowner. See landowner report in Appendix C. b Potential impact of offset management issues raised is a decline in offset quality. c See landowner report in Appendix C.
15	The approval holder must ensure that independent audits of compliance with the conditions are conducted as requested in writing by the Minister.	Not applicable	Not requested by Minister

CONDITION OF APPROVAL	REQUIREMENT	COMPLIANT/NON- COMPLIANT	EVIDENCE SUPPORTING CLAIMS REGARDING COMPLIANCE OF NON-COMPLIANCE
16	 For each independent audit, the approval holder must: a provide the name and qualifications of the independent auditor and the draft audit criteria to the Department; b only commence the independent audit once the audit criteria have been approved in writing by the Department; and c submit an audit report to the Department within the timeframe specified in the approved audit criteria. 	Not applicable	Not requested by Minister
17	The approval holder must publish the audit report on the website within 10 business days of receiving the Department's approval of the audit report and keep the audit report published on the website until the end date of this approval.	Not applicable	Not requested by Minister
18	Within 30 days after the completion of the action, the approval holder must notify the Department in writing and provide completion data.	Not applicable	AirTrunk can confirm the Action has been completed, as the footprint of the building works is complete.

2 ANNUAL MONITORING – OFFSET MANAGEMENT PLAN

Annual monitoring to evaluate progress must be against the objectives set out in section 8 of the Offset Management Plan (OMP) (EHP, 2019a). Results have been compiled against these objectives in reference to Table 8 of the OMP (EHP, 2019a). This table is provided in Appendix B.

2.1 SUMMARY OF RESULTS

2.1.1 DETAILED VEGETATION MONITORING

Detailed vegetation monitoring was undertaken as per Section 8.2 of the OMP. Detailed vegetation monitoring is to be undertaken in years 1 - 4, 6, 8 & 10. The full results of this monitoring are provided in Appendix B.

YEAR 2 MONITORING SUMMARY

Key results of vegetation monitoring are summarised below:

- Biomass percentage cover was assessed as being 20.3%, down from 21.6% of vegetative cover in Year 1. Intertussock space was assessed as being 4.3 % up from 3.5%. See Table B.3 in Appendix B-2. Targets as per the OMP for biomass percentage cover and inter-tussock space are >20%, and 20-40% respectively. Although only slightly improved from Year 1, these improvements should be considered in the context of a 2021 declared La Nina year, which would have encouraged substantial vegetative growth in Year 2.
- Coverage of high threat exotic weeds was assessed as being at 15 % down from 40%. This is largely due to the successful control of Wild Oats from crash grazing.
- The native species Common woodruff Asperula conferta, Red-leg Grass Bothriochloa macra, and Cut-leaf Goodenia Goodenia pinnatifida were identified within the offset area during this vegetation assessment. Common Woodruff and Red-leg Grass were recorded by previous consultants although not by WSP in year 1. Cut-leaf Goodenia was not previously recorded. These issues have been raised with the landowner. The landowner has detailed responses to issues identified in Appendix C.
- Plains Grassland EVC 132 was assessed as having a Habitat Hectare score of 47.44/100 within the offset area. This score will likely increase again following successful implementation of future management.
- Feather Heads *Ptilotus macrocephalus* was not observed in year 2.
- Great Mullein *Verbascum thapsus was recorded in year 2, this species was not previously recorded by WSP, or by EHP. There is the possibility for not compliance if this species is not kept below 1%.

2.1.2 STRIPED LEGLESS LIZARD MONITORING

Striped Legless Lizard population monitoring was undertaken as per section 8.3 of the OMP. Results of Striped Legless Lizard monitoring is provided in Table B.4, Appendix B-3. The location of the tile grids checked is shown in Appendix B-5.

Striped Legless Lizard surveys are to be undertaken in years 1 - 4, 6, 8 & 10.

YEAR 2 MONITORING SUMMARY

No Striped Legless Lizards were observed during the two prescribed checks in year 2. With only two checks, this does not indicate that the species is not present or is declining, however it does imply that the species is not present in high

density yet. The Preliminary Documentation (PD), reports that 'a population of SLL was detected during targeted surveys, multiple age cohorts were observed suggesting a sustainable, breeding population is present within the offset site' (EHP, 2019c). The PD and OMP do not detail any survey results.

Section 6.7 of PD (EHP, 2019c) states that 'the desired outcome is the maintenance and improvement of the SLL population.' It is noted that the language is non-committal in this being a *desired* outcome. The OMP only commits to habitat improvement of the site (OMP section 5.4 (EHP, 2019a)), rather than maintenance or improvement of the population. With an improvement in NTGVVP, SLL habitat is considered similarly improved.

2.1.3 MONITORING OF MANAGEMENT ACTIONS

Monitoring against Table 8 of the OMP – Management Actions Table, was undertaken and is provided as Table B.1, Appendix B-1.

MANAGEMENT PLAN MONITORING SUMMARY

The key results of this monitoring are summarised below:

- Pulse grazing had been undertaken at the time of inspection. See Landowner reporting in Appendix C. Pulse grazing appears to have successfully assisted in the control of weedy annual species with a greatly reduced coverage of Wild Oats *Avena barbata from year1.
- Landowner reporting as per state requirements is comprehensive and accurate.
- Fences are in excellent condition and fit for purpose.
- Rabbits were not observed, warrens appeared abandoned. No Fox scats were observed. No fox dens were observed.
 Warrens were reported to be hand-collapsed and baited, and Foxes and Rabbits hunted with longarm rifles in December 2021 Landowner reporting Appendix C.
- There needs to be greater effort to minimise off target / overspray when conducting weed control. Weed control in NTGVVP is recommended to be undertaken by personnel experienced in the application of herbicide in conservation areas and minimising off-target damage. Table B.5 Image 3 shows control of indigenous species *Salsola tragus*. This species may appear as a thistle however it is an indigenous saltbush. Weed control in NTGVVP is recommended to be undertaken by personnel experienced in the identification of indigenous flora species.
- As mentioned above Feather Heads *Ptilotus macrocephalus* was not observed in year 2, this may be due to grazing
 pressure, errant herbicide application, or natural mortality.

REFERENCES

DOE 2014. Annual Compliance Report Guidelines. *In:* ENVIRONMENT, D. O. T. (ed.). Commonwealth of Australia. EHP 2019a. Offset Management Plan: 5-95 Birds Road, Balliang, Victoria (EPBC 2019/8417).

EHP 2019b. Offset Site Assessment: 5 - 95 Birds Road, Balliang, VIctoria.

EHP 2019c. Preliminary Documentation fo the Proposed Development at 210 Swann Drive, Derrimut, Vic (EPBC 2019/8417).

APPENDIX A MAPS OF IMPACT AREA AND OFFSET

AREA REPLICATED FROM EPBC APPROVAL 2019/8417



APPENDICES

1. <u>Appendix 1</u>: the location of the proposed action, as demarcated by the red line and labelled 'Study area'.



64

Ecological Vegetation Class Plains Grassland EPBC Act-listed ecological community Natural Temperate Grassland of the Victorian Volcanic Plain



2. <u>Appendix 2</u>: the location of the offset which must be secured under condition 3, as demarcated by the blue dotted line and labelled 'Offset area'.



APPENDIX B OFFSET MANAGEMENT PLAN; ANNUAL MONITORING APPENDICES



APPENDIX B-1 OFFSET MANAGEMENT PLAN MONITORING RESULTS – YEAR 2

Table B.1 Management actions table and reporting year 2

REPORT DETAILS

Assessor/s	Justin Pegg		
Dates	Striped Legless Lizard (SLL) survey dates	26 October and 9 November 2021	
	NTGVVP monitoring date/s	26 October 2021	
	Offset site monitoring date/s	26 October 2021	
Landowner reporting	Landowner reporting forms completed and attached?	Attached at Appendix C	

YEAR	AREA	MANAGEMENT ACTION DESCRIPTION – OMP	TIMING	ENVIRONMENTAL OUTCOME TO BE ACHIEVED – OMP	COMPLIANT / NON-COMPLIANT / NOT APPLICABLE (AS AT NOV 2020)	
Fencing	1	1	1			
1-10	NTGVVP and 10.5	Maintain fencing in good condition around entire boundary of all sites where fencing exists or is required Refer Section 5.5.2 of OMP		Maintain fencing to DELWP fencing standards in BushBroker Information Sheet 12 - Standards for Management — Fencing	Compliant	Fencing repaired/renewed. Fencing is fit for the purpose of stock exclusion, as per the updated <i>Management standards for native</i> <i>vegetation offset sites</i> (DELWP 2019) with 7 strands of wire. Fencing is around perimeter of wider paddock rather than the immediate offset area.

YEAR	AREA	MANAGEMENT ACTION DESCRIPTION – OMP	TIMING	ENVIRONMENTAL OUTCOME TO BE ACHIEVED – OMP	COMPLIANT / NON-COMPLIANT / NOT APPLICABLE (AS AT NOV 2020)	
1-10		Erect temporary fencing around offset site during grazing exclusion period (if stock present during this period within the property cannot be confined to certain areas) Refer Section 5.5.3 of OMP	October - November	Exclude stock from the offset site during exclusion period to protect NTGVVP community.	Compliant	Stock not grazing wider paddock year-round. Stock is excluded from offset area with the exception of stock used for pulse grazing for biomass control.
1-10		If a threat arises erect an additional fence immediately around the entire boundary of the offset site Refer Section 5.5.2 of OMP	Immediately on identification of threat	Erect fencing to DELWP fencing standards in BushBroker Information Sheet 12 — Standards for Management — Fencing	Compliant.	Fencing not required around offset area as threats not identified.
1		Establish posts to mark the boundary of the offset site in accordance with		Facilitate management and monitoring of the offset site.	Compliant	Boundary of offset site is delineated on ground by wooden survey pegs at vertices of offset area. These survey pegs were reported to have been placed by surveyor.

YEAR	AREA	MANAGEMENT ACTION DESCRIPTION – OMP	TIMING	ENVIRONMENTAL OUTCOME TO BE ACHIEVED – OMP	COMPLIANT / NON-COMPLIANT / NOT APPLICABLE (AS AT NOV 2020)	
	ha of SLL habitat	advice from a qualified ecologist and land surveyor Refer Section 5.5. I. of OMP		Delineate location of temporary exclusion fence.		
Woody W	eeds					
1-10	NTGVVP and 10.5	Eliminate all new and emerging woody weeds Refer Section 5.5.3 of OMP	Ongoing	Eliminate woody weeds (<1% cover)	Compliant	Control of woody weeds is being undertaken. Coverage of woody weeds appears to be less than 1% of vegetative cover.
Herbaceo	ous Weeds					
1-10	10.5 ha of NTGVVP and 10.5 ha of SLL habitat	Refer to Table 4	Refer to Table	Eliminate all high threat weeds (<1% cover) within offset site. Minimise off-target damage (avoid all native plants)	Compliant.	Coverages of herbaceous weeds to be controlled were approximately equal to, or less than coverages listed in Table 4 of the OMP. Coverage of Wild Oat * <i>Avena fatua</i> was around 30% after year 1 of management. This is now much reduced following biomass management to a coverage of around 5%. While this measure has been assessed as compliant, there is the potential for non-compliance if future efforts are not improved on, working toward the target of <1% coverage of high threat weeds as per Table 8 of the OMP. At the time of assessment

YEAR	AREA	MANAGEMENT ACTION DESCRIPTION – OMP	TIMING	ENVIRONMENTAL OUTCOME TO BE ACHIEVED – OMP	COMPLIANT / NON-COMPLIANT / NOT APPLICABLE	ANNUAL ASSESSMENT OF PROGRESS (AS AT NOV 2021)
					(AS AT NOV 2020)	
						there remained large patches of untreated and seeding Serrated Tussock * <i>Nassella trichotoma</i> , and other untreated grassy herbaceous weeds. See image 1 Table B.5.
						It should be noted that significant overspray of grassland is still occurring as a result of weed control efforts. This issue was previously raised with the landowner, and the need to minimise off-target damage when applying herbicide discussed.
						The OMP discusses herbicide application in terms of spot- spraying. This should be interpreted as knap-sacking. If quick sprays or rigs are to be used these should only be used at low- pressures and at close range with high-accuracy wands. An example of overspray is shown in Image 2 Table B.5. Weed control in NTGVVP is recommended to be undertaken by personnel experienced in the application of herbicide in areas of conservation and minimising off target damage.
						Table B.5 Image 3 shows control of indigenous species <i>Salsola tragus</i> . Although this species may appear as a thistle it is an indigenous saltbush. Weed control in NTGVVP is recommended to be undertaken by personnel experienced in the identification of indigenous flora species.
1-10		Eliminate all new & emerging herbaceous weeds	Ongoing.	<1% cover of all new and emerging herbaceous weeds at the end of Year 10	Compliant	Herbaceous and grassy weeds were listed by previous assessors of the site (EHP, 2019b). Great Mullein <i>*Verbascum thapsus</i> was recorded in year 2, this species was not previously recorded

YEAR	AREA	MANAGEMENT ACTION DESCRIPTION – OMP	TIMING	ENVIRONMENTAL OUTCOME TO BE ACHIEVED – OMP	COMPLIANT / NON-COMPLIANT / NOT APPLICABLE (AS AT NOV 2020)	
	ha of SLL habitat	Refer Section 5.5.3 of OMP				by WSP, or by EHP. There is the possibility for not compliance if this species is not kept below 1%.
Pest Anin	nals					
1-10	10.5 ha of NTGVVP and 10.5 ha of SLL habitat	Control rabbits and foxes. Refer to Table 5 for a list of control methods and timing of actions Refer Section 5.5.4 of OMP	Refer to Table 7	No surface disturbance within the offset site No active rabbit warrens to be present No active fox dens to be present No rubbish/artificial harbour present Minimal artificial piles of logs and rocks	Compliant	There was not apparent surface disturbance across the offset area. Rabbits were not observed and one warren appeared abandoned. No fox scats or fox dens were observed. Warrens were reported to be hand-collapsed and baited, and foxes and rabbits hunted with longarm rifles in December 2021 – Landowner reporting Appendix C. No rubbish or artificial harbour was present No artificial piles of logs or rocks were observed
1-10	NTGVVP and 10.5	Monitor and control rabbits and foxes Refer Section 5.5.4 of OMP	Ongoing	Reduction in the abundance of pest animals, and no detectable impacts to the native grassland	Compliant	 The presence of rabbits is mentioned in section 5.5.5.1 of the OMP (EHP, 2019a) and both foxes and rabbits are mentioned as identified on site in the preliminary assessment of the offset site (EHP, 2019b). Current pest levels appear to be lower to that discussed in these documents being: <i>small</i> [rabbit] <i>warrens recorded within and surrounding the offset site</i>. <i>Small amount of</i> [fox] <i>disturbance, no dens observed</i>.

YEAR	AREA	MANAGEMENT ACTION DESCRIPTION – OMP	TIMING	ENVIRONMENTAL OUTCOME TO BE ACHIEVED – OMP	COMPLIANT / NON-COMPLIANT / NOT APPLICABLE (AS AT NOV 2020)	
						Rabbits were not observed, one warren appeared abandoned. No fox scats or fox dens were observed. Warrens were reported to be hand-collapsed and baited, and foxes and rabbits hunted with longarm rifles in December 2021 – Landowner reporting Appendix C.
1-10	10.5 ha of NTGVVP and 10.5 ha of SLL habitat	Monitor and control all new and emerging pest animals Refer Section 5.5.4 of OMP	Ongoing	Control numbers of any new & emerging pest animals	Compliant	No new pest animals were observed beyond those listed in the OMP.
Biomass I	Ianagemen	t	1			
1-10		Pulse grazing Refer Section 5.5.5 of OMP	length of continuous grazing is four weeks with at least two weeks rest between cycles. Stock generally excluded	Stock must be removed should total vegetation cover fall to or below Sufficient bare ground (approximately 20% to 40% cover) maintained in order to maintain space for recruitment of herbs and grasses. No loss of native plant diversity as a result of grazing regimes. Reduction in weed cover.	Non compliant	 Pulse grazing had been undertaken at the time of inspection. See Landowner reporting in Appendix C. Pulse grazing appears to have successfully assisted in the control of weedy annual species with a greatly reduced coverage of Wild Oats *<i>Avena barbata</i> from year 1.

YEAR	AREA	MANAGEMENT ACTION DESCRIPTION – OMP	TIMING	ENVIRONMENTAL OUTCOME TO BE ACHIEVED – OMP	COMPLIANT / NON-COMPLIANT / NOT APPLICABLE (AS AT NOV 2020)	
			-November Stock removed immediately following any high rainfall events.			
Detailed na	ative vegeta	ntion monitoring			1	
		Monitoring Refer Section 8.2 of OMP	Spring/Summer	Allow for ongoing auditing of the effectiveness of management. Reports will include a review of past management works against the performance targets and objectives contained within this OMP.	Compliant	A Habitat Hectare Assessment was undertaken on 26 October 2021. Plains Grassland EVC 132 within the offset area was assessed as having a Habitat Hectare score of 47.44/100. This score will likely increase again following successful implementation of future management. 14 1m x 1m plots were assessed for Biomass coverage, and inter- tussock space. Biomass levels were assessed as being 20.3% down from 21.6% of vegetative cover. Inter-tussock space was assessed as being 4.3% up from 3.5%. See Table B.3 in Appendix B-2. Although only slight improvements on year 1, these improvements should be considered in context with 2021 being a declared La Niña year. Higher than usual biomass would be expected in a La Niña year. Coverage of high threat exotic weeds was assessed as being at 15 % down from 40%. This is largely due to the successful control of Wild Oats from crash grazing.

YEAR	AREA	MANAGEMENT ACTION DESCRIPTION – OMP	TIMING	ENVIRONMENTAL OUTCOME TO BE ACHIEVED – OMP	COMPLIANT / NON-COMPLIANT / NOT APPLICABLE	
					(AS AT NOV 2020)	Common woodruff <i>Asperula conferta</i> , Red-leg Grass <i>Bothriochloa macra</i> , and Cut-leaf Goodenia <i>Goodenia</i> <i>pinnatifida</i> were identified within the offset area during this vegetation assessment.
Striped Legless Lizard Monitoring	SLL habitat	Monitoring Refer Section 8.3 of OMP	Spring/Summer	Striped Legless Lizard monitoring not included in Management Actions Table of OMP. Outcomes to be achieved gained from section 8.3. No decline in SLL population No degradation of SLL habitat Re-evaluation of management and implementation of adaptive management if required.	Compliant	Survey 1 for Striped Legless Lizard was undertaken on 26 October and survey 2 on 9 November 2021. No Striped Legless Lizard <i>Delma impar</i> were observed during the two prescribed surveys. The Preliminary Documentation – PD, there is reported ' <i>a population of SLL was detected during</i> <i>targeted surveys, multiple age cohorts were observed suggesting</i> <i>a sustainable, breeding population is present within the offset</i> <i>site</i> ' (EHP, 2019c). The PD and OMP do not however detail any survey results. Although no SLL have been recorded in monitoring across years 1 and 2, with only two checks of survey grids, it is not reasonable to conclude that the species is not present or is declining. The results do however imply that the species is not present in high density yet. Species observed during survey include Little Whip Snake <i>Parasuta flagellum</i> , Large Striped Skink <i>Ctenotus robustus</i> , Common Blue-tongued Lizard <i>Tiliqua scincoides</i> , Eastern Brown Snake <i>Pseudonaja textilis</i> . Section 6.7 of PD (EHP, 2019c) states that 'the desired outcome is the maintenance and improvement of SLL population.' It is

WSP Feburary 2022 Page B-1-8

YEAR	AREA	MANAGEMENT ACTION DESCRIPTION – OMP	TIMING	ENVIRONMENTAL OUTCOME TO BE ACHIEVED – OMP	COMPLIANT / NON-COMPLIANT / NOT APPLICABLE	
					(AS AT NOV 2020)	noted that the language is non-committal in this being a <i>desired</i> outcome. The OMP only commits to habitat improvement (section 5.4 (EHP, 2019a)), rather than maintenance or improvement of the population. With an improvement in NTGVVP, SLL habitat is considered similarly improved.
Annual rep	10.5 ha of	Prepare and submit an annual report and photo monitoring to DELWP and DAWE. Refer Section 5.5.7 and 8.1 of OMP	Submit at least 2 months prior to on-title agreement anniversary date	Annual report is signed, dated and submitted by the landowner at least 2 months prior to the anniversary date of on-title agreement registration Report provides enough detail in the form of written comments and supporting evidence that an assessor can easily determine the completion of / progress against the commitments for the offset site. Allow for ongoing auditing of the effectiveness of management.	Compliant	Landowner has completed annual reporting requirements. This is attached in Appendix C. Photopoints were reported as being completed although not provided to WSP by the date of the preparation of this report. Landowner reporting as per state requirements is comprehensive and accurate. WSP Photopoints are mapped in Appendix B-5, and photos are provided in Appendix E.

YEAR	AREA	MANAGEMENT ACTION DESCRIPTION – OMP	TIMING	ENVIRONMENTAL OUTCOME TO BE ACHIEVED – OMP	COMPLIANT / NON-COMPLIANT / NOT APPLICABLE (AS AT NOV 2020)	
				Reports will include a review of past management works against the performance targets and objectives contained within this OMP. Future management priorities will also be detailed in these reports. Obligations of the Landowner have been met and the obligations form is signed, dated and submitted with the annual report		
5	and 10.5	Review effectiveness of OMP. Refer Section 5.5.8 and 8.1 of OMP	End of Year 5.	If existing OMP is not leading to the ongoing maintenance and improvement of the NTGVVP community, a review will be undertaken, and a new management plan prepared for the remaining 5 years of management.	Not applicable	

Source: (EHP, 2019a)¹

¹ EHP 2019. Offset Management Plan:5-95 Birds Road, Balliang, Victoria (EPBC 2019/8417).

Project No PS120946 Annual Compliance Report (EPBC 2019/8417) 31/10/2020 to 31/10/2021 Commercial Development at 210 Swann Drive, Derrimut, Victoria AirTrunk

APPENDIX B-2 FLORISTICS

ORIGIN	COMMON NAME	SCIENTIFIC NAME	НТ
	Sheep's Burr	Acaena echinata	
*	Silvery Hair-grass	Aira caryophyllea subsp. caryophyllea	
	Common Wheat-grass	Anthosachne scabra s.l.	
*	Cape weed	Arctotheca calendula	
	Common woodruff	Asperula conferta	
	Kneed Spear-grass	Austrostipa bigeniculata	
	Rough Spear-grass	Austrostipa scabra ssp. scabra	
*	Bearded Oat	Avena barbata	у
	Red-leg Grass	Bothriochloa macra	
*	Soft Brome	Bromus hordeaceus subsp. hordeaceus	у
*	Red Brome	Bromus rubens	у
*	Saffron Thistle	Carthamus lanatus	
	Drooping Cassinia	Cassinia arcuata	#
	Windmill Grass	Chloris truncata	
*	Spear Thistle	Cirsium vulgare	у
	Slender Bindweed	Convolvulus angustissimus ssp. omnigracilis	
	Sieber Crassula	Crassula sieberiana s.l.	
*	Artichoke Thistle	Cynara cardunculus subsp. flavescens	у
*	Cocksfoot	Dactylis glomerata	у
	Dark Bottle-washers	Enneapogon nigricans	
	Hairy Willow-herb	Epilobium hirtigerum	
*	Big Heron's-bill	Erodium botrys	
	Blue Heron's-bill	Erodium crinitum	
*	Galenia	Galenia pubescens var. pubescens	у
*	Silky Cudweed	Gamochaeta calviceps	
	Cut-leaf Goodenia	Goodenia pinnatifida	
	Varied Raspwort	Haloragis heterophylla	
*	Barley-grass	Hordeum leporinum	
*	Smooth Cat's-ear	Hypochaeris glabra	
	Finger Rush	Juncus subsecundus	
*	Wimmera Rye-grass	Lolium rigidum	у

Table B.2 Flora species, origin, and consideration of high-threat weeds

ORIGIN	COMMON NAME	SCIENTIFIC NAME	HT
*	African Box-thorn	Lycium ferocissimum	у
*	Horehound	Marrubium vulgare	у
	Common Nardoo	Marsilea drummondii	
*	Burr Medic	Medicago polymorpha	
*	Serrated Tussock	Nassella trichotoma	у
*	Toowoomba Canary-grass	Phalaris aquatica	
*	Buck's-horn Plantain	Plantago coronopus	
*	Ribwort	Plantago lanceolata	
	Feather Heads	Ptilotus macrocephalus	
*	Onion Grass	Romulea rosea	
*	Sweet Briar	Rosa rubiginosa	у
	Common Wallaby Grass	Rytidosperma caespitosum	
	Bristly Wallaby-grass	Rytidosperma setaceum	
	Apple of Sodom	Solanum linnaeanum	
*	Common Sow-thistle	Sonchus oleraceus	
*	Rat-tail Grass	Sporobolus africanus	
	Kangaroo Grass	Themeda triandra	
*	Narrow-leaf Clover	Trifolium angustifolium var. angustifolium	
*	Hop Clover	Trifolium campestre var. campestre	
	Five-minute Grass	Tripogon loliiformis	
*	Twiggy Mullein	Verbascum virgatum	у
*	Great Mullein	Verbascum thapsus	у
*	Squirrel-tail Fescue	Vulpia bromoides	
30	Totals		15

Table B.3	Biomass assessment results

PLOT	BIOMASS COVERAGE	BARE GROUND / INTER-TUSSOCK SPACE
1	5	5
2	20	5
3	20	2
4	10	2
5	20	5
6	20	10
7	10	5
8	30	5
9	35	5
10	30	5
11	15	2
12	15	2
13	30	5
14	25	2
Averages	20.3	4.3

APPENDIX B-3 SLL SURVEY RESULTS

EFBC2019/8417

Table B.4 Striped Legless Lizard survey results Oddber-November 2021

ROECT	DATE	TME	TEMPERA TURE	COVER	WIND	RANN THE PAST 24 HOURS	Cufrent Rain	relativ E Humdity %		grid Number	grid Start Time	SIL RECORD ED	SIL SKINS RECORD ED	SPECESRECORDED	GRIDEND TME
Balliang	2021-10-26	12:58:00	159	<20%	Nne	Nne	None	66	1	5	125600	0	0	EastemBrownSnake_Pseuchnaja textilis x 1 Unidentified/Snake x 1 Little Whip/Snake_Parasuta flagellum x 1 Spotted/MarshFrog x 4 Spotted/MarshFrog x 1	13:16:00
Balliang	2021-10-26	12:47:00	159	2040%	Slight	Nne	None	52	1	4	12:48:00	0	0	Eastern Brown Snake_Pseuchnaja textilis	12:58:00
Balliang	2021-10-26	12:32:00	16	2040%	Light	Nne	Nore	52	1	3	12:33:00	0	0	Eastern Brown Snake_Pseuchnaja textilis Spotted Marsh Frog	12:44:00
Balliang	2021-10-26	12:01:00	158	40-60%	Slight	Nne	Næ	50	1	1	12:01:00	0	0	Eastern Brown Snake_Pseuchnaja textilisLittle Whip Snake_Parasuta flagellum Unidentified.Skink	12:13:00
Balliang	2021-10-26	12:03:00	15.6	40-60%	Slight	Nne	Nme	56	1	6	12:04:00	0	0	LittleWhipSnake_Parasuta flagellumx2	12:26:00
Balliang	2021-10-26	12:15:00	16	40-60%	Slight	Nne	Nne	50	1	2	12:16:00	0	0	Eastern Brown Snake_Pseuchnaja textilis	12:25:00
Balliang	2021-10-26	11:36:00	14.7	40-60%	Nne	Nme	Nme	57	1	7	11:37:00	0	0	SpottedMarshFrogx4(1withredmarkings)	1157.00
Balliang	2021-10-26	11.06.00	15.1	40-60%	Slight	Nme	None	61	1	8	11:07:00	0	0	SpottedMarshFrogx 1	11:28:00
Balliang	2021-10-26	10:30:00	14.7	4060%	Slight	Nne	Næ	64	1	9	10:31:00	0	0	EastemBrownSnake_Pseudoraja textilis x 1 LittleWhipSnake_Parasuta flagellumx 5 UnidentifiedSkink x 1 (likely C. rubustus)	1052.00
Balliang	2021-10-26	10:03:00	139	40-60%	Slight	Nne	Næ	66	1	10	10:08:00	0	0	LittleWhipSnake_Parasuta flagellumx4 EasternStripedSkink_Ctenotus robustusx2	102000
Balliang	2021-11-09	14:07:00	218	>80%	Slight	Nme	Næ	41	2	1	14:07:00	0	0	Eastern Brown Snake_Pseuchraja textilis x 2 Little Whip Snake_Parasuta flagellumx 1 Unidentified Skink x1	14:17:00
Balliang	2021-11-09	1355:00	21.4	>80%	Slight	Nne	Nne	37	2	2	1357:00	0	0		14:04:00
Balliang	2021-11-09	13:37:00	212	60-80%	Slight	Nne	Nne	41	2	3	13:38:00	0	0		135000
Balliang	2021-11-09	13:14:00	182	>80%	Nme	Nne	None	48	2	4	13:15:00	0	0	Little Whip Snake_Parasuta flagellum Unidentified Snake skin x 1	1331.00
Balliang	2021-11-09	12:56:00	183	40-60%	Nme	Nne	Nme	54	2	5	1257.00	0	0	LittleWhipSnake_Parasuta flagellumx2	13.07.00
Balliang	2021-11-09	12:22:00	17.7	2040%	Slight	Nme	Nme	53	2	6	12:23:00	0	0	LittleWhipSnake_Parasuta flagellumx 1	12:39:00



FROLECT	DATE	TME	TEMPERA TURE	COMER	WIND	RANN THE PAST24 HOURS	Current Ran		SURVEY NUMBER	grid Number	grid Start Time	SL RECORD ED		SPECIESRECORDED	GRDEND TME
Balliang	2021-11-09	12:07:00	184	2040%	Slight	Nme	None	53	2	7	12.08.00	0	0	SpottedMarshFrogx 1	12:18:00
Balliang	2021-11-09	115000	175	2040%	Nne	None	Nme	50	2	8	1151:00	0	0		12.08.00
Balliang	2021-11-09	11:36:00	17	40-60%	Nne	Nme	None	50	2	9	11:37:00	0	0		11:44:00
Balliang	2021-11-09	11:19:00	17	40-60%	Slight	Nme	Nme	55	2	10	1121.00	0	0	LittleWhipSnake_Parasuta flagellumx2	113100

Reporting period: 31/10/2019-31/10/2020



APPENDIX B-4 HABITAT HECTARE ASSESSMENT SHEETS

<i>Treeless</i> Vegetati	on Quality Field Assessment Sheet	Department of Sustainability and Environment
Site Name/No. 5-9 Bird	Version 1.4 - July 2009 Sha Dallary Location	e 9/11/21
Assessor(s)	Map Name/No AMO	G / MGA
Tenure	EVC 52-61 Bior	egion
	'Site Condition Score'	

Understorey Life forms

LF Code from EVC benchmark	# spp observed / Benchmark spp.	% cover observed / Benchmark % cover	Present	Modified				
GH	112	.115	1	X				
MA	10 / 17.	5-1/20	1					
SH	414	1.2/5		$\boldsymbol{\lambda}$				
174		115	×,	X				
Mrg	19 /13	31.2/40	1	×/				
MNY	114	1/5	1/					
BL	n/a	20/20	/	×				
	1	1						
	1	1						
	/							
	1	1						
	1	1						
	1	1						
		/						
Present	For life forms with benchmark cover of < 10%, considered 'present' if • any specimens are observed. For life forms with benchmark cover of ≥ 10%, considered 'present' if • the life form occupies at least 10% of benchmark cover.							
Modified	 The me form occupies at least 10% of benchmark cover. For life forms with benchmark cover of <10%, then considered substantially 'modified' if the life form has either: < 50% of the benchmark species diversity; or no reproductively-mature specimens are observed. 							
(apply only where life form is `present')	 substantially 'mo < 50% of ben < 50% of ben ≥ 50% of ben specimens but 	h benchmark cover dified' if the life for chmark cover; or chmark species div chmark cover due the cover of repro- be benchmark cover	rm has either: ersity; or largely to imm ductively-matu	ature canopy				

Understorey	Score	14520
Category & Description		
All strata and Life forms effect	tively absent	0
Up to 50% of life forms prese	ent	5
\geq 50% to 90% of Life forms present	 of those present, ≥ 50% substantially modified 	10
	 of those present, < 50% substantially modified 	E III
\geq 90% of Life forms present	 of those present, ≥ 50% substantially modified 	15
	 of those present, < 50% substantially modified 	Ø
	 of those present, none substantially modified 	25

ack of Weeds	5	D	
Cotonomi & Decoviction	'hig	h threat' we	eds [*]
Category & Description	None	≤ <i>50%</i>	> 50%
> 50% cover of weeds	4	2	0
25 - 50% cover of weeds	7	6	4
5 - 25% cover of weeds	11	9	7
< 5% cover of weeds**	15	13	11

* proportion of weed cover due to 'high threat' weeds - see EVC benchmark for guide.

'High threat' weed species are defined as those introduced species (including non-indigenous 'natives') with the ability to out-compete and substantially reduce one or more indigenous life forms in the longer term assuming ongoing current site characteristics and disturbance regime.

The EVC benchmark lists typical weed species for the EVC in the bioregion and provides an estimate of their 'invasiveness' and 'impact'. In general, those weed species considered to have a *high impact* are considered *high threat* regardless of their invasiveness.

** if total weed cover is negligible (<1%) and high threat weed species are present then score '13'.

Recruitment	Score					
Percentage cover of recruitment area [#]	High native herb diversity*	Low native herb diversity*				
0 to 5% cover	0	Ò				
> 5% to 20% cover	6	3				
> 20% to 40% cover	10	6				
> 40% to 60% cover	6	3				
> 60% to 90% cover	3	1				
> 90% cover	0	0				

[#] cumulative % cover of bare ground, bryophytes/lichens and soil crust

* high native herb diversity defined as ≥ 50% of benchmark diversity within 'herb' life forms

		12
Organic Litter	Score	
Category & Description	Dominated by native organic litter	Dominated by non-native organic litter
< 10% of benchmark cover	0	0
< 50% or > 150% of benchmark cover	3	2
\geq 50% or \leq 150% of benchmark cover	5	4



Treeless Vegetation Quality Field Assessment Sheet

Version 1.4 - July 2009

r

m

ogs (where applicable ⁺)	Scor	'е
Category & Description	Large logs present*	Large logs absent [#]
10% of benchmark length	0	0
< 50% of benchmark length	3	2
≥ 50% of benchmark length	5	4

Large logs defined as those with diameter ≥ 0.5 of benchmark large tree dbh.

+ Applicable to some shrublands and scrubs (refer to EVC benchmark as a guide). Where applicable assess in accordance with the habitat hectares method for logs in treed EVCs. Note that most shrublands and scrubs do not contain a large tree component and hence a large log assessment is not required (refer to EVC benchmark as a guide). Such EVCs should be scored as if 'large logs present'.

* present if large log length is \geq 25% of EVC benchmark log length.

absent if large log length is < 25% of EVC benchmark log length.

'Landscape Context Score'

Patch Size	Score	LD
Category & Description		
< 2 ha		1
Between 2 and 5 ha		2
Between 5 and 10 ha		4
Between 10 and 20 ha		6
\geq 20 ha, but 'significantly disturbed'*		0
≥ 20 ha, but not 'significantly disturbed'*		10

 'significantly disturbed' defined as per RFA 'Old Growth' analyses eg. roading, coupes, grazing etc. – effectively most patches within fragmented landscapes.

istance to		Score U
Distance	Core Area not significantly disturbed*	Core Area significantly disturbed*
> 5 km	0	0
to 5 km	2	1
< 1 km	4	3
contiguous	5	4

Neighbourhood Score Radius % Native Weighting vegetation* from site -01 100 m 30 0.03 0.04 1 km 10 0.03 5 km 10 subtract 2 if the neighbourhood is 'significantly disturbed' Add Values and 'round-off'

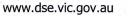
* to nearest 20%.

Multiply % native vegetation x Weighting for each radius from the zone (eg. $40\% \times 0.03 = 1.2$); then add values to obtain final Neighbourhood Value.

* defined as per RFA 'Old Growth' analyses.

		'Site	Con	ditio	on Se	core'		C	ndsc onte Score	xt	
Component	Understorey	Lack of Weeds	Recruitment	Organic Litter	Logs (<i>if applicable</i>)	Standardiser	Subtotal	Patch Size	Neighbourhood	Distance to Core Area	Total 100
Score	15	(0	3	/	1.4	Nº18	g	0	0	600.64

29×1.76 = 79 Lef +8 = 6744





Department of Sustainability and Environment

APPENDIX B-5 MAPPING



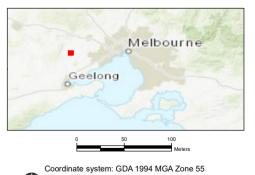


PS120946 5-95 Birds Rd, Balliang EPBC 2019/8417

Figure 1 5-95 Birds Rd, Balliang – ecological monitoring year 1 - 2020

Legend

- Biomass Monitoring Points
- X Photopoints
- Road
- Cadastre
- Reptile Survey Tile Grids
- CFL-3069_02 Site 1



Scale ratio correct when printed at A3

1:4,000

Date: 14-Dec-20

Author: Angela Sun

Data sources: VicMap 2020, WSP 2020 © WSP Austalla Pty Ld ("WSP") Copyright in the drawings, information and data recorded ("the information") is the property of WSP. This document and the information are solely for the use of the authorised recipient and this document may not be used, copied or reproduced in whole or part for any purpose other than that which it was supplied by WSP. WSP makes no representation, undertakes no duty and accepts no responsibility to any third party who may use or rely upon this document or the information. NCSI Central Council and Supplications and Supplications and the APPROVED FOR AND ON BEHALF OF WSP Austalia Py Ltd.


APPENDIX B-6 PHOTO LOG

Table B.5 Photos of offset area









APPENDIX C LANDOWNER REPORTING



Department of Environment Land, Water & Planning Annual Report Form

Enter management year here: Year 2

Management Agreement: VC CFL - 3069

Enter Landowner name(s) here: Kylie Buttigieg

Site Code: 02

Site-Zone	Standard to be achieved	Management action description (write each management action description from your final management actions table below)	Timing	Action Complet ed (Yes/No)	Description of Actions and observed outcomes (Include or attach evidence of actions completed / comments / observed outcomes)
Site 02	Fencing	To Protect the Site from threats	On going	YES	Maintenance to all boundary fences which were already in good condition. All boundary fences had ** Ring lock added to reinforce for Sheep. Fences are regularly inspected throughout the year. See receipts for Ring lock and Fencing Invoices Also, a new fence was erected NOT on the Offset Site. This fence prevents our Sheep from having access to the Site when the Sheep are to be excluded from Site.
All	7 Photo Points	7 Photo Monitor Points	October	Yes	 7 Photo Point locations were selected across the Site and Photos taken See Map and Photos marked 1a, 2a, 3a, 4a, 5a, 6a, 7a Note we usually take photos the last weekend of October but we had a large rain event that prevented us from taking photos that weekend (access across entire Site difficult) and the light was very bad for photography. They were taken the first weekend of November.
All	Elimination of all Woody Weeds	Woody weeds to be eliminated Sweet Briar Rose & African Boxthorn by end of Year 2	Year Round	Yes	 Any new Briar Rose plants have been hand chipped and removed from Site throughout the year. As we had eliminated at the end of last year it was easy to remove new plants this year. African Boxthorn plants have been hand cut and their stumps painted with herbicide. We are monitoring the stumps to see if there are in fact dead but there are no living African Boxthorn on the Site. As with the Briar Rose we will continue to monitor and remove any new bushes as they grow. (See attachment 3 Log Book) while the plants have been killed, we are still working at removing some of the dead bushes and this is not an easy task especially with the larger ones. As we are allowed limited access on management tracks but most areas are in accessible only on foot. We have worked hard in eliminating the African Boxthorn from the Site as we needed to remove this Woody Weed by the end of year 2. We have been successful in doing so and will continue to remove dead carcasses and monitor both African Box Thorn and Briar Rose and eliminate any new plants.

Site-Zone	Standard to be achieved	Management action description (write each management action description from your final management actions table below)	Timing	Action Complet ed (Yes/No)	Description of Actions and observed outcomes (Include or attach evidence of actions completed / comments / observed outcomes)
					Woody weeds have been eliminated from Site and will continued to be monitored. (See attachment 3 Log Book)/ (See receipts for Chemicals)
All	New and emerging woody weeds	Monitor for new and emerging woody weeds and eliminate.	Ongoing	Yes	No other woody weeds were detected. As pointed out last year there are some native Cassinia Shrubs scattered around the Site that are native to the area we will continue to monitor them to make sure they do not get out of control. Smaller plants that do appear are being hand pulled from time to time so that the numbers don't become a problem.
All	Control High threat herbaceous and grassy weeds	Control all high threat herbaceous and grassy weeds to ensure cover does not increase beyond current cover.	Year round Early Spring & Summer Early Spring & Summer Early Spring & early Summer Spring & early Summer Spring & Summer Spring & Summer	Yes Yes Yes Yes Yes Yes	 Serrated Tussock Targeted spot spray year-round concentrating efforts on areas with infestations a reduction in the amount across the good progress across the Site we will continue to be sprayed year-round. Spear Thistle plants have been sprayed and seed heads hand removed early Spring and continued to be sprayed through Summer with a reduction in all zones. Toowoomba Canary-Grass Plants have been spot sprayed early spring and continued to be sprayed during early Summer with a reduction of plants in all zones also Sheep help to control this weed and further grazing will help reduce further. Saffron Thistle Spot Sprayed and hand chipped (seed heads removed from Site) early Spring and continued to be sprayed early Summer with a high reduction of plants in all zones. Horehound Spot sprayed and hand chipped Spring and continued to be sprayed early Summer with a reduction in plants in all zones. Galenia has been spot sprayed Spring and continuing through Summer and a good reduction in all zones.

Site-Zone	Standard to be achieved	Management action description (write each management action description from your final management actions table below)	Timing	Action Complet ed (Yes/No)	Description of Actions and observed outcomes (Include or attach evidence of actions completed / comments / observed outcomes)
					Please see log book attachments and photos showing dying weeds and receipts for chemical/herbicide. Also a receipt for empty chemical drums from a recycling program called Drummuster. There has been a reduction of high threat herbaceous weeds on Site. We continue to spray though out the Summer months.
All	Control all low threat Herbaceous Weeds	Ensure all low threat herbaceous Weeds do not increase beyond current levels	Spring & early Summer February - October	Yes Yes Yes Yes	 Ribwort Pulse grazing has been beneficial in reducing numbers in all zones. Wild Oat Pulse grazing has been beneficial in reducing numbers in all zones. White Clover Pulse grazing has been beneficial in reducing numbers. Wild Turnip Pulse Grazing has been beneficial in reducing numbers. Soft Broome Pulse Grazing has been beneficial in reducing numbers. All of the above herbaceous have decreased and Biomass Grazing will continue to reduce numbers further when Sheep go on the Offset site after the exclusion period has passed. New weeds were identified on Site, the following are spot sprayed or removed.
All	New and emerging high threat & herbaceous weeds	Ensure weed cover does not increase beyond current levels and monitor for new and emerging high threat.	Year round	Yes	Sticky Cape Gooseberry, Artichoke Thistle, Fleabane and Great Mullein. Reduction across the Site and will continue to be monitored. Report by Richard Boon from DLEWP dated 7 April, 2021 was very helpful in identifying these weeds.
All	Biomass Management	Biomass management	February – October	Yes	 Grazing Sheep as per management Plan to control herbaceous weeds such as Wild Oat, Turnip and White Clover and Toowoomba Canary Grass and Soft Broome. Three Pulse Grazing events have taken place this year. They did happen quite close together as we still had problems getting a large enough flock. We did secure a large mob of approximately 250 Merino sheep from a neighbour and ajisted the sheep before they were sent to market while grazing over an area of approximately 40 hectares. See Log Book Entries for dates with rest periods in between. We are currently building our own flock of sheep we have a flock 53 Aussie White & Dorper and Dorper Cross Sheep. We are expecting these to lamb in the first half of 2022. Therefore, we will be ready to put our Sheep on the Site as soon as the exclusion period has passed

Site-Zone	Standard to be achieved	Management action description (write each management action description from your final management actions table below)	Timing	Action Complet ed (Yes/No)	Description of Actions and observed outcomes (Include or attach evidence of actions completed / comments / observed outcomes)
					 We definitely saw the benefit of pulse grazing. Straight after they came off the Site we had a significant rainfall event and the pasture grew and another graze would have benefitted but it was after the exclusion period. We would like to put forward the proposal of putting a low impact fence between Sites 1 and 2 in the 6 meter exclusion zone. We think that it would greatly assist in the management of the two Sites and assist with more targeted grazing by rotating areas. We currently have our Sheep rotating in smaller paddocks not on the Offset Site and supplementary feeding when needed. We need to have our own sheep as ajistment comes with lots of issues having our own flock means we can graze whenever we need and not rely on others. Temporary fencing is not really practical. Dorper's can be quite hard on fences and While temporary fencing might be sufficient for Merino Sheep it is definitely not good for Dorper and Dorper X and even Aussie Whites. Log Book and Receipts from Farm Supply and photos of Sheep.
All	Pest Animals	Rabbits & Foxes	Year round	Yes	Active and non-active rabbit warrens were baited and hand collapsed in December 2021 and if detected while spraying for weeds from time to time during the year. Also, rabbits and foxes were hunted (with long arm on foot) across the entire property throughout the year. see attachment 3 Log Book
All	New & emerging pest Animals	Monitor & Control	Year round	Yes	No new threats have been detected.

Standard to be achieved	Management action description (write each management action description from your final management actions table below)	Timing	Action Complet ed (Yes/No)	Description of Actions and observed outcomes (Include or attach evidence of actions completed / comments / observed outcomes)
	Standard to be achieved			Standard to be achieved Images for a constraint action accompation Timing Complet ed Complet description from your final Timing Complet

Site-Zone	Standard to be achieved	Management action description (write each management action description from your final management actions table below)	Timing	Action Complet ed (Yes/No)	Description of Actions and observed outcomes (Include or attach evidence of actions completed / comments / observed outcomes)

Site- Zone	Management Action	Management action description	Timing	Complet ed (Yes/No)	Include or attach supporting evidence of actions completed / comments / observations
	Annual reporting				

Site- Zone	Management Action	Management action description	Timing	Complet ed (Yes/No)	Include or attach supporting evidence of actions completed / comments / observations
All	Annual report is signed, dated and submitted by the landowner at least 2 months before the anniversary date of the agreement The annual report is a useful opportunity to make comprehensive comments and observations, giving a picture of the current condition of the site(s), issues identified, works undertaken and actions still required. You are encouraged to create a separate report to include in your annual reporting each year that captures this detailed information. The benefits of monitoring your vegetation condition and identifying issues and management undertaken, is that it aids you to gauge the success of management on the condition of native vegetation over time. The Department is also able to use this information to assist with the assessment of your compliance with the agreement and provides us with useful information and data for future management advice. Obligations of the landowner (compliance with section 6 of the Landowner Agreement) have been met, and I have read, signed, dated and submitted the obligations form with the annual report.	 Prepare and submit an annual report providing evidence of works carried out. Where the actions were not carried out provided evidence as to the reason why. Include supporting evidence by: detailed written observations & additional report photo point monitoring map of zones & photo points photographs of works undertaken receipts/invoices for materials & works carried out, including by contractors log books of works carried out obligations of the landowner form payment method is correct Receipts of seeds / seedlings ordered or purchased including a table/list of the species, numbers of each species (can estimate if using seeds), provenance Site log - table/list of numbers of species planted/recruiting or germinated, including: numbers of each species by life form that are present/survived and/or were replaced for that year 	Submit at least 2 month prior to agreeme nt annivers ary date		 obligations of the landowner form where applicable: payment method is correct detailed written observations & additional report photo point monitoring map of zones & photo points photographs of works undertaken receipts/invoices for works carried out, including by contractors log books of works carried out Receipts seeds/seedlings, provenance, table of species list & numbers Site log / table of plantings/germination & survival numbers by life form

I hereby declare that the supplied information is accurate and complies with reporting requirements under General Conditions under the Second Schedule of the DELWP Management Agreement.

Signed: Kylie Louise Buttigieg

Date: 23/12/2021

APPENDIX D DECLARATION OF ACCURACY



491 Providing false or misleading information to authorised officer etc.

- (1) A person is guilty of an offence if the person:
 - (a) provides information or a document to another person (the recipient); and
 - (b) knows the recipient is:
 - (i) an authorised officer; or
 - (ii) the Minister; or
 - (iii) an employee or officer in the Department; or
 - (iv) a commissioner;

performing a duty or carrying out a function under this Act or the regulations; and

- (c) knows the information or document is false or misleading in a material particular.
- (2) The offence is punishable on conviction by imprisonment for a term not more than 1 year, a fine not more than 60 penalty units, or both.

Note: Subsection 4B(3) of the Crimes Act 1914 lets a court fine a body corporate up to 5 times the maximum amount the court could fine a person under this subsection.

The declaration below should be attached to the compliance report and signed by the approval holder. If the approval holder has sub-contracted the project (or part thereof), or the preparation of the compliance report, the responsibility for accuracy still lies with the approval holder:

Declaration of accuracy

In making this declaration, I am aware that sections 490 and 491 of the *Environment Protection and Biodiversity Conservation Act 1999* (Cth) (EPBC Act) make it an offence in certain circumstances to knowingly provide false or misleading information or documents. The offence is punishable on conviction by imprisonment or a fine, or both. I declare that all the information and documentation supporting this compliance report is true and correct in every particular. I am authorised to bind the approval holder to this declaration and that I have no knowledge of that authorisation being revoked at the time of making this declaration.

Signed	- Jo Corr
Signed	× 1/

Full name	(please print)	Justin Pegg
i un manne	(piease pinie)	

Position (please print) Associate Ecologist

Organisation (please print including ABN/ACN if applicable) WSP Australia Pty Ltd ABN: 80 078 004 798

Date 18 / 02 / 2022

APPENDIX E WSP PHOTOPOINTS – DECEMBER 2020



E1 PHOTOPOINTS

In addition to data collected by the Landowner, WSP established 7 photopoints equidistant across the offset area as per section 5.5.7 of the OMP (EHP, 2019a). Photopoints are as mapped in Appendix B-5. All photos are facing due north - 360 degrees.

Table E.1 WSP photopoints – October 2021







